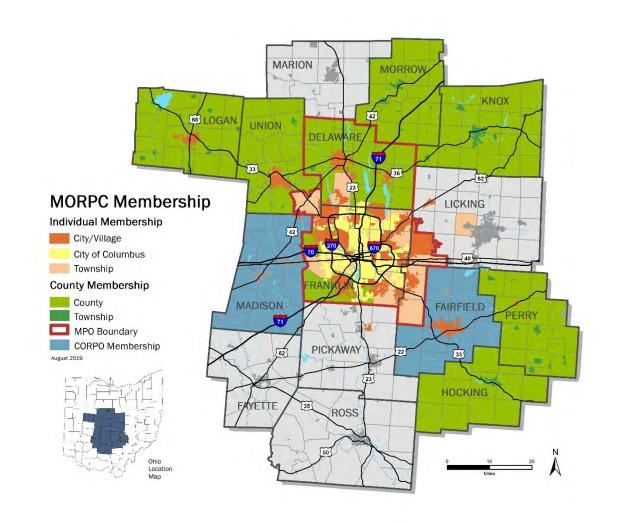




WHO IS MORPC?



- Transportation & Infrastructure Development
- Planning & Sustainability
- Data & Mapping
- Residential Services
- Government Affairs
- Communications & Engagement



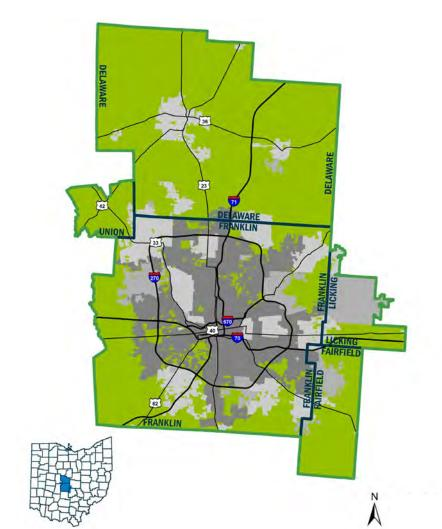


WHAT IS THE METROPOLITAN TRANSPORTATION PLAN (MTP)?

- Identifies regional transportation strategies and projects
- Long-range (20+ years)
- Fiscally constrained
- Formal document submitted to ODOT and USDOT every 4 years



METROPOLITAN PLANNING AREA



The Metropolitan Transportation
Plan includes only communities
within the official MPO boundary.



WHY IS IT IMPORTANT?

- Central Ohio is growing
 - Demographics are changing
 - Preferences are changing
 - Demands on the transportation system are changing
- Transportation projects must be on MTP to be eligible for federal funding



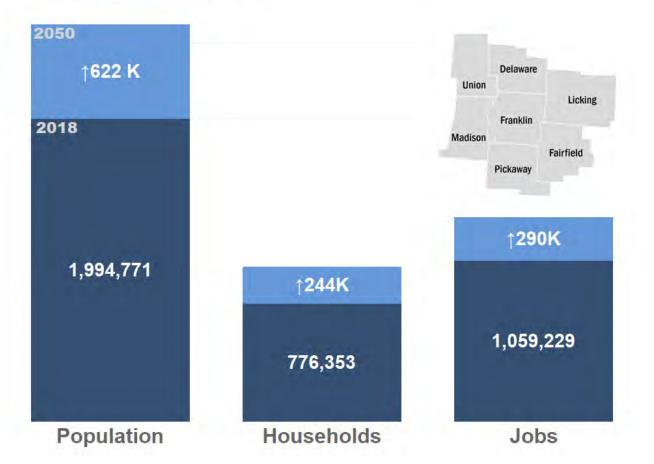




POPULATION & EMPLOYMENT FORECASTS

Projected Growth

7-County Central Ohio Region







PREFERENCES ARE CHANGING

We want options.











More Mobility



Green Space





REGIONAL GOALS

REDUCE PER CAPITA ENERGY
CONSUMPTION AND PROMOTE
ALTERNATIVE FUEL RESOURCES
TO INCREASE AFFORDABILITY
AND RESILIENCE OF REGIONAL
ENERGY SUPPLIES



PROTECT NATURAL
RESOURCES AND MITIGATE
INFRASTRUCTURE
VULNERABILITIES TO MAINTAIN
A HEALTHY ECOSYSTEM AND
COMMUNITY



POSITION CENTRAL OHIO TO ATTRACT AND RETAIN ECONOMIC OPPORTUNITY TO PROSPER AS A REGION AND COMPETE GLOBALLY



CREATE SUSTAINABLE NEIGHBORHOODS TO IMPROVE RESIDENTS' QUALITY OF LIFE



INCREASE REGIONAL
COLLABORATION AND EMPLOY
INNOVATIVE TRANSPORTATION
SOLUTIONS TO MAXIMIZE THE
RETURN ON PUBLIC
EXPENDITURES

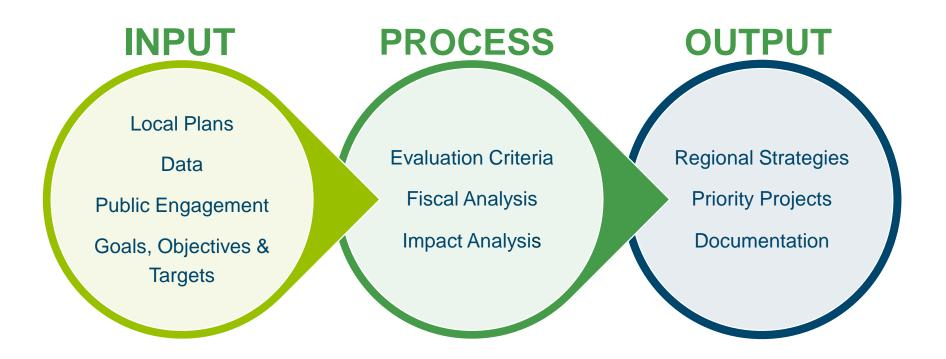


USE PUBLIC INVESTMENTS TO BENEFIT THE HEALTH, SAFETY, AND WELFARE OF PEOPLE







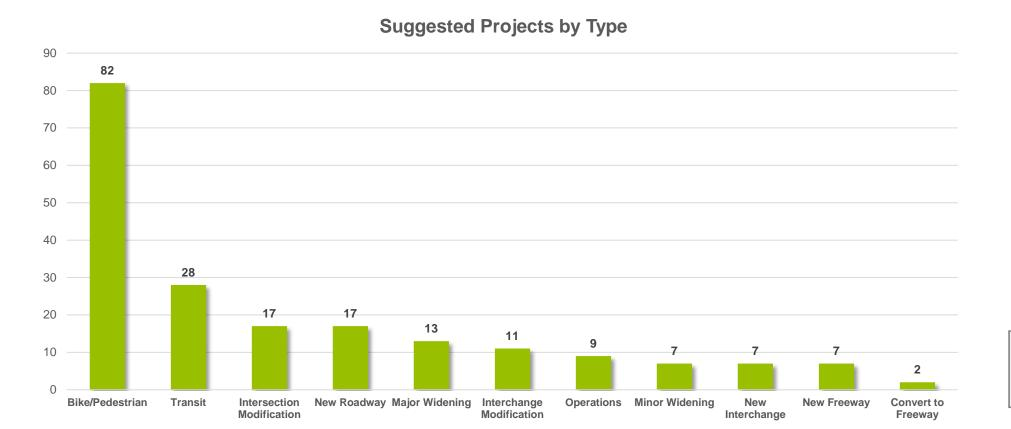






STRATEGY & PROJECT IDENTIFICATION

Most suggested project type: Stand-alone Bike & Pedestrian





REGIONAL STRATEGIES

- System Management
 - Physical Preservation
 - Operations
 - Safety & Security
 - Demand Management
- System Development
 - Bike & Pedestrian Infrastructure
 - Transit Infrastructure
 - Freight Rail Infrastructure
 - Multimodal Infrastructure Connections
 - Roadway Infrastructure



MTP WEBMAP

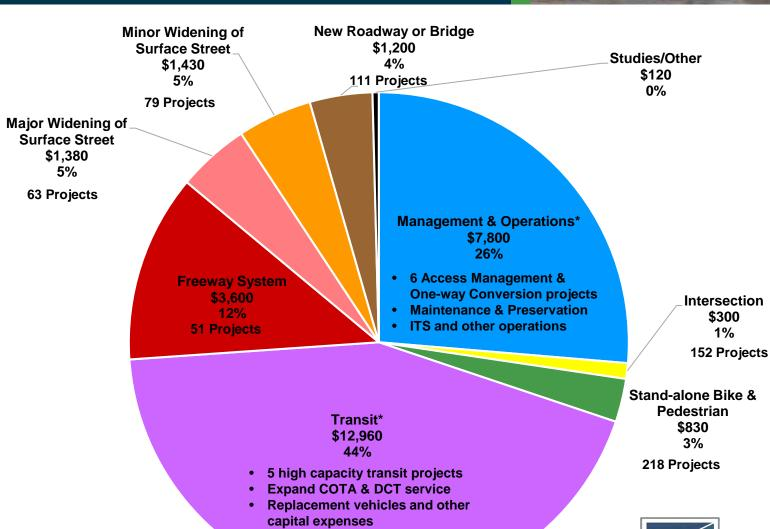
- Draft projects viewable on interactive webmap
 - Zoom
 - Pan
 - Click for project info
- www.morpc.org/mtp2050







DRAFT FISCAL ANALYSIS



Total: \$29.6 billion





NEXT STEPS

- December 2019 February 2020
 - Community presentations
 - Draft document available in February
 - February 26, 2020 Public Open House at MORPC
- April 3, 2020 Public comment period closes
- May 2020 Plan Adoption

WHAT ARE WE ASKING OF YOU?

- Review & Comment
 - Draft plan
 - Comment period ends April 3, 2020
- Contact
 - mtp@morpc.org
 - For hard copies or translated materials:
 - bschneck@morpc.org
 - 614-233-4130
- Information
 - www.morpc.org/mtp





Thea Walsh, AICP

DIRECTOR, TRANSPORTATION & INFRASTRUCTURE DEVELOPMENT

TWALSH@morpc.org

P. 614.233.4160



MTP PROJECT LEAD:

Maria Schaper, AICP

TRANSPORTATION PLANNING MANAGER

MSCHAPER@morpc.org

P. 614.233.4153

111 Liberty Street, Suite 100 Columbus, OH 43215

www.morpc.org