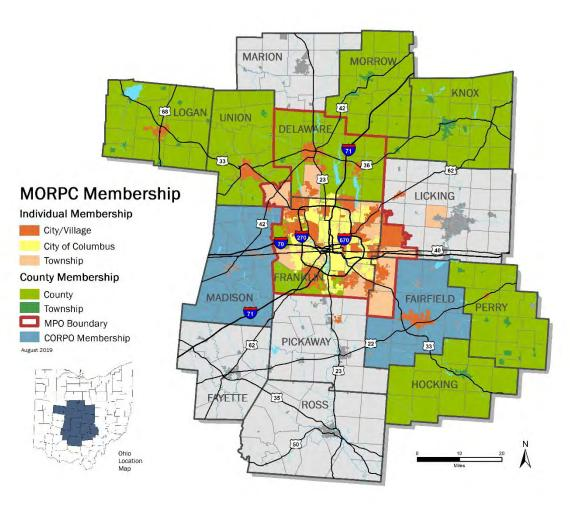


REGIONAL TRANSPORTATION PRIORITIES

PUBLIC COMMENT PERIOD



WHO IS MORPC?



- Transportation & Infrastructure Development
- Planning & Sustainability
- Data & Mapping
- Residential Services
- Government Affairs
- Communications & Engagement



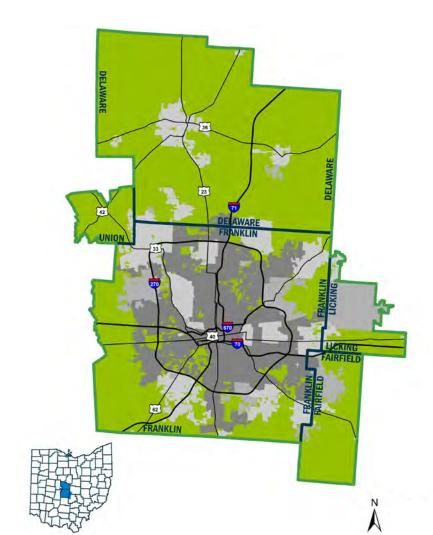


WHAT IS THE METROPOLITAN TRANSPORTATION PLAN (MTP)?

- Identifies regional transportation strategies and projects
- Long-range (20+ years)
- Fiscally constrained
- Formal document submitted to ODOT and USDOT every 4 years



METROPOLITAN PLANNING AREA



The Metropolitan Transportation Plan includes only communities within the official MPO boundary.



WHY IS IT IMPORTANT?

- Central Ohio is growing
 - Demographics are changing
 - Preferences are changing
 - Demands on the transportation system are changing
- Transportation projects must be on MTP to be eligible for federal funding



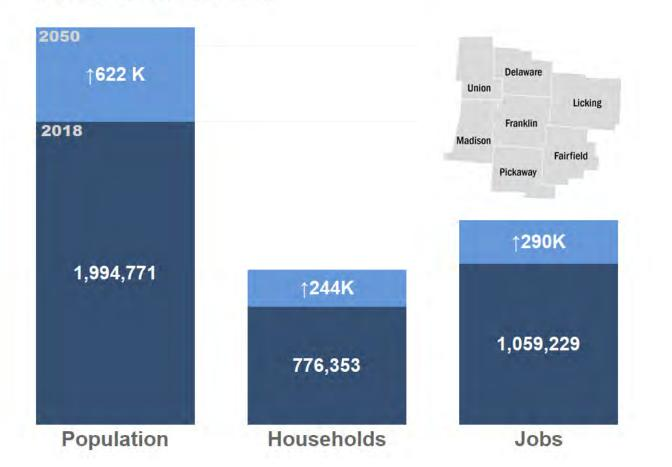




POPULATION & EMPLOYMENT FORECASTS

Projected Growth

7-County Central Ohio Region







PREFERENCES ARE CHANGING

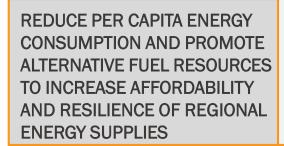
We want options.







REGIONAL GOALS





PROTECT NATURAL RESOURCES AND MITIGATE INFRASTRUCTURE VULNERABILITIES TO MAINTAIN A HEALTHY ECOSYSTEM AND COMMUNITY



POSITION CENTRAL OHIO TO ATTRACT AND RETAIN ECONOMIC OPPORTUNITY TO PROSPER AS A REGION AND COMPETE GLOBALLY



CREATE SUSTAINABLE NEIGHBORHOODS TO IMPROVE RESIDENTS' QUALITY OF LIFE



INCREASE REGIONAL COLLABORATION AND EMPLOY INNOVATIVE TRANSPORTATION SOLUTIONS TO MAXIMIZE THE RETURN ON PUBLIC EXPENDITURES

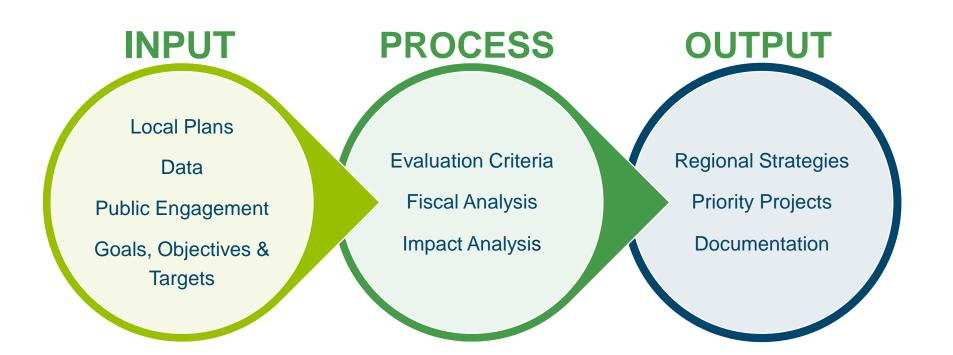


USE PUBLIC INVESTMENTS TO BENEFIT THE HEALTH, SAFETY, AND WELFARE OF PEOPLE







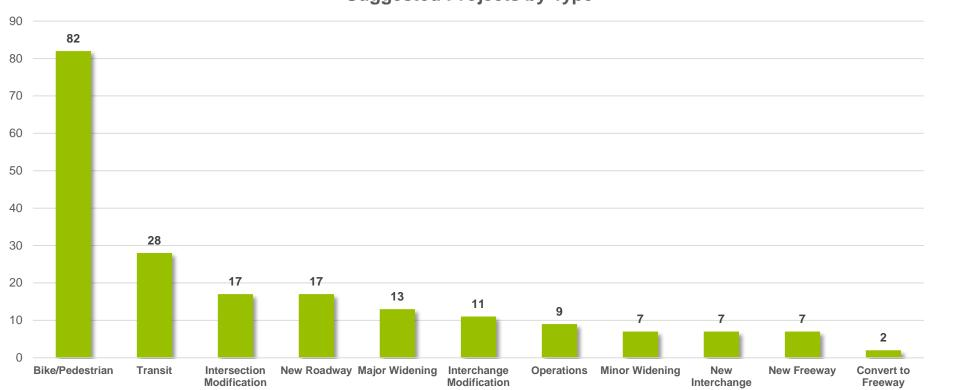






STRATEGY & PROJECT IDENTIFICATION

Most suggested project type: Stand-alone Bike & Pedestrian



Suggested Projects by Type



REGIONAL STRATEGIES

- System Management
 - Physical Preservation
 - Operations
 - Safety & Security
 - Demand Management
- System Development
 - Bike & Pedestrian Infrastructure
 - Transit Infrastructure
 - Freight Rail Infrastructure
 - Multimodal Infrastructure Connections
 - Roadway Infrastructure





MTP WEBMAP

- Draft projects viewable on interactive webmap
 - Zoom
 - Pan
 - Click for project info
- www.morpc.org/mtp2050





DRAFT FISCAL Minor Widening of New Roadway or Bridge Surface Street \$1,200 Studies/Other 4% \$1,430 **ANALYSIS** \$120 5% 111 Projects 0% 79 Projects Major Widening of Surface Street \$1,380 5% 63 Projects Management & Operations* \$7,800 26% • 6 Access Management & **Freeway System One-way Conversion projects** \$3,600 Intersection Maintenance & Preservation 12% \$300 • ITS and other operations Total: \$29.6 billion **51 Projects** 1% 152 Projects Stand-alone Bike & Pedestrian Transit* \$830 \$12,960 3% 44% 218 Projects • 5 high capacity transit projects **Expand COTA & DCT service** Replacement vehicles and other capital expenses MID-OHIO REGIONAL

*cost includes activities in addition to specific projects



NEXT STEPS

- December 2019 February 2020
 - Community presentations
 - Draft document available in February
 - February 26, 2020 Public Open House at MORPC
- April 3, 2020 Public comment period closes
- May 2020 Plan Adoption

WHAT ARE WE ASKING OF YOU?

- Review & Comment
 - Draft plan
 - Comment period ends April 3, 2020
- Contact
 - <u>mtp@morpc.org</u>
 - For hard copies or translated materials:
 - <u>bschneck@morpc.org</u>
 - 614-233-4130
- Information
 - <u>www.morpc.org/mtp</u>







Thea Walsh, AICP

DIRECTOR, TRANSPORTATION & INFRASTRUCTURE DEVELOPMENT

TWALSH@morpc.org

P. 614.233.4160

MTP PROJECT LEAD:

Maria Schaper, AICP

TRANSPORTATION PLANNING MANAGER

MSCHAPER@morpc.org

P. 614.233.4153

111 Liberty Street, Suite 100 Columbus, OH 43215

www.morpc.org