VISIONZERO COLUMBUS DRIVE SAFE. WALK SAFE. BIKE SAFE.



VISIONZER® COLUMBUS DRIVE SAFE. WALK SAFE. BIKE SAFE.



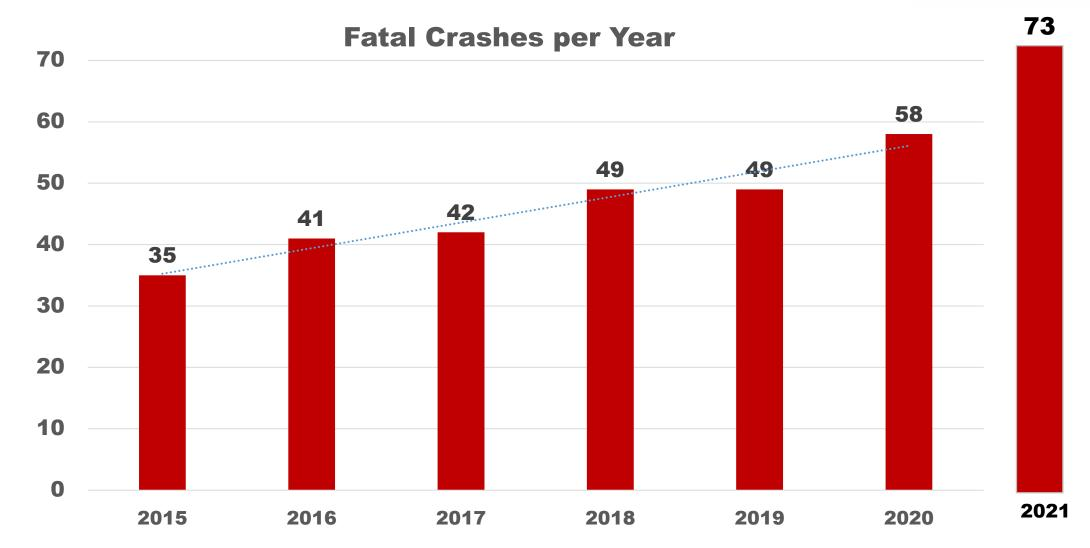
What is Vision Zero?

Simply put, it's a national movement to end **fatal** and **serious injury** traffic crashes.









• Chart shows number of crashes on non-freeways (it is not the number of people killed as sometimes multiple people are killed in one crash)





1. Traffic deaths and severe injuries are acknowledged to be preventable







2. Human life and health are prioritized within all aspects of transportation systems







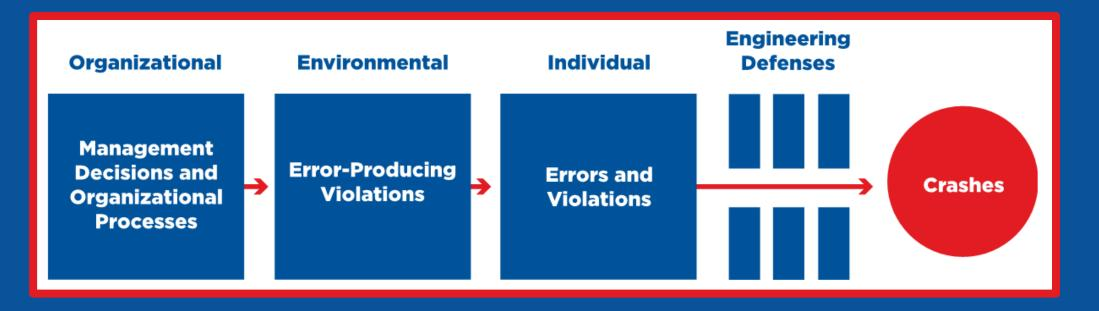
3. Acknowledgement that human error is inevitable, and transportation systems should be forgiving








4. Safety work should focus on systems-level changes above influencing individual behavior







5. Speed is recognized and prioritized as the fundamental factor in crash severity







Vision Zero Columbus

Collaborative, multi-agency effort

THE CITY OF **COLUMBUS**

DEPARTMENT OF PUBLIC SERVICE









COLUMBUS PUBLIC HEALTH COLUMBUS STATE

COMMUNITY COLLEGE

COTA













Vision Zero Columbus Action Plan 1.0







columbus.gov/visionzero

VISIONZERO COLUMBÚS





High Injury Network

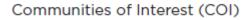


Severe or Fatal Crashes

Happen on 10% Columbus Streets

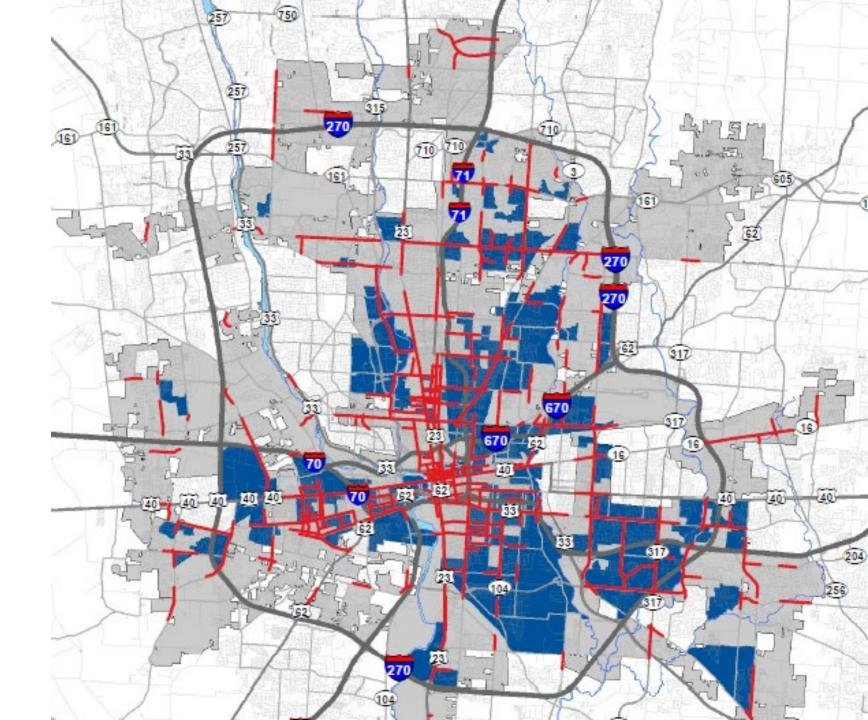
VISIONZER® COLUMBUS DRIVE SAFE. WALK SAFE. BIKE SAFE.

Focus



High Injury Network (HIN)

Columbus Corporate Boundary







Action Plan Strategies

The actions and strategies are organized in four goals that cut across agency boundaries and get to the heart of eliminating fatal and serious crashes:



PLAN AND BUILD SAFE STREETS FOR ALL USERS



PROMOTE A CULTURE OF SAFETY



IDENTIFY AND COMMIT RESOURCES



DO IT BETTER: ENHANCE PROCESSES AND COLLABORATION





Plan and Build Safe Streets for ALL Users

 More focus/Attention/Space for Vulnerable Road Users – Pedestrians, Cyclists, and Motorcyclists.

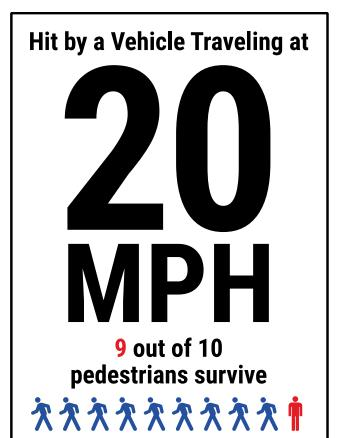
Reduce Speeds



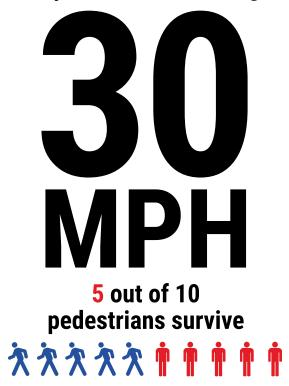


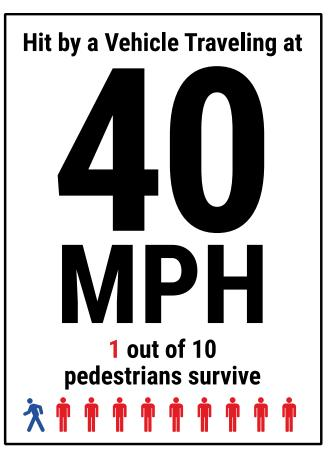


Speed kills



Hit by a Vehicle Traveling at







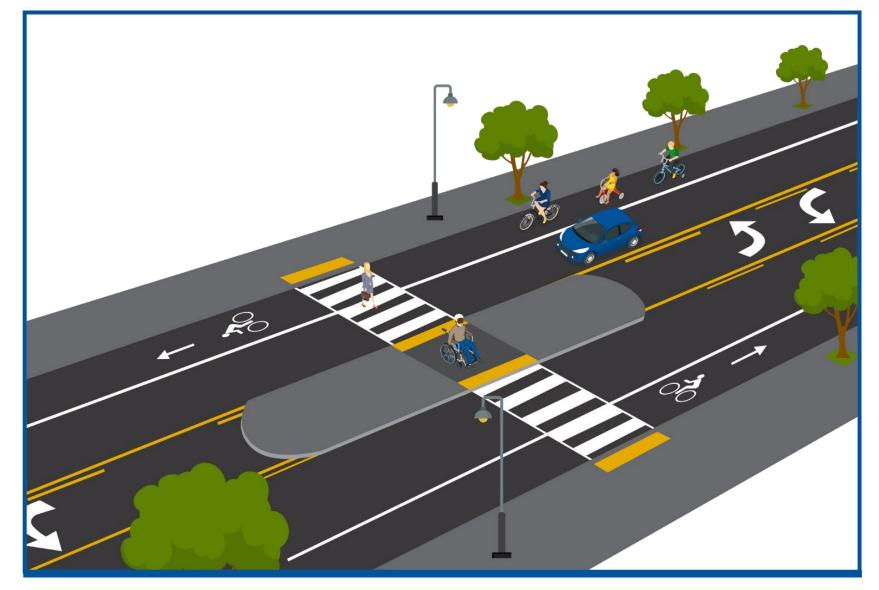


Risk Factors













PROCEDURES

POLICIE

S

Plan and Build Safe Streets for ALL Users

Policies:

- Columbus DPS Design Manual Standards or Ped/Bike Facilities (incl Complete Street Guidance)
- Columbus DPS New Crosswalk Policy
- Columbus DPS New Sight Distance Policy
- ODOT's Multimodal Design Guide





Plan and Build Safe Streets for ALL Users

Infrastructure:

- 133 crosswalks Installed/upgraded with more to come
- Intersections rebuild, and upgrade night flash signals
- Corridors road diets, new products



VISIONZER® COLUMBUS DRIVE SAFE. WALK SAFE. BIKE SAFE.



Promote a Culture of Safety

- Create a Multilingual
 Communications/Education Plan
- Adding safety messaging on COTA buses and stops



VISIONZER® COLUMBUS DRIVE SAFE. WALK SAFE. BIKE SAFE.





Promote a Culture of Safety

 Columbus City Schools will include annual traffic safety curriculum for ALL grade levels









Enhance Processes and Collaboration

- Investigating all the fatal crash sites and determine if improvements can be made
- Support legislation to discourage distracted driving
- Online Traffic Court Pilot City Attorney's Office and County Courts







CHALLENGES:

- The Covid Effect
- Enforcement
- Politics/Legislation
- Culture
- Courage







For more info go to:

columbus.gov/visionzero