

OARC SAFETY UPDATES

June 28, 2024



SAFE STREETS CENTRAL OHIO 2024



September 26, 2024
Wigwam Event Center
Pickerington, Ohio

Hear from engaging speakers, participate in a Safe System Approach Implementation workshop, share resources and ideas, and network with colleagues from around Central Ohio on various aspects of traffic safety.







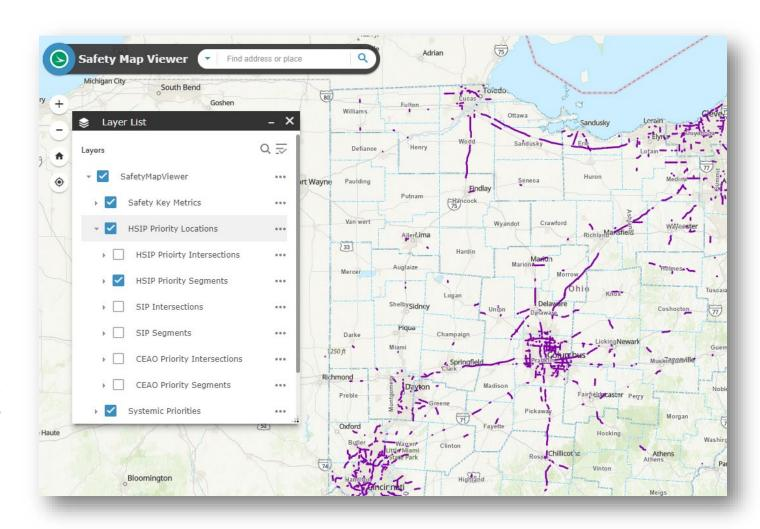


HSIP Priority Lists for 2024

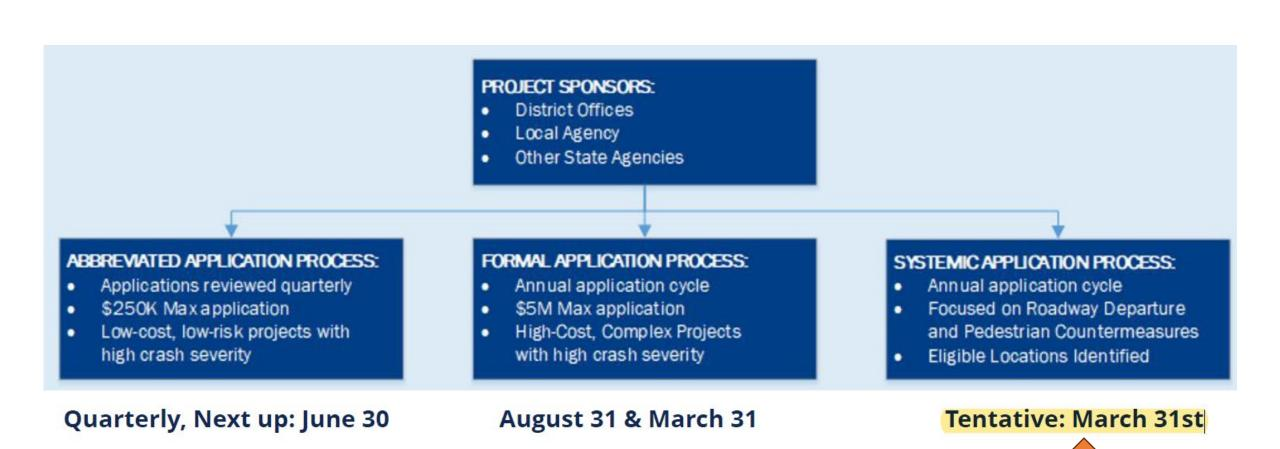
	Α	В	С	D	E	G		Н	I J	K
1					Rank/List/Location					Site/Type
2 R	ank 📲	List ▼	District	County	Name	▼ Route	▼	Begin Log 🔻	End Log ▼ Site Type	
3	1	Urban Freeway	6	Franklin	I-670	IR-670		3.9	4.4 Segment	
4	1	Urban Non-Freeway	6	Franklin	US 33	US-33		1.7	2.2 Segment	
5	1	Urban Intersection	6	Franklin	Cleveland Ave, Morse Rd	CR-17, CR-75		2.51	0.00 Intersection	Undivided Urban Signal 4-Leg
6	1	Suburban Non-Freeway	6	Franklin	W BROAD ST	US-40		5.4	5.9 Segment	
7	1	Suburban Intersection	6	Delaware	Columbus Pike, W Powell Rd	SR-750, US-23		1.35	0.00 Intersection	Undivided Urban Signal 4-Leg
8	1	Rural Intersection	6	Delaware	Fancher Rd, State Route 605	CR-20, SR-605		0.26	0.00 Intersection	Undivided Rural No Control, Yield, Tw
9	1	Rural Non-Freeway	6	Delaware	STATE ROUTE 37	US-36		17.30	17.80 Segment	
10	1	Rural Freeway	6	Madison	I-70	IR-70		10.1	10.6 Segment	
11	2	Urban Freeway	6	Franklin	I-270	IR-270		24.4	24.9 Segment	
12	2	Urban Non-Freeway	12	Cuyahoga	JENNINGS FWY,SR-176	SR-176		13.1	13.6 Segment	
13	2	Suburban Non-Freeway	4	Mahoning	E MAIN ST	US-224		18.8	19.3 Segment	
14	2	Urban Intersection	12	Cuyahoga	Harvard Ave, Lee Rd	MR-14552, MR-14580		2.54	0.00 Intersection	Undivided Urban Signal 4-Leg
15	2	Rural Non-Freeway	5	Fairfield	COLUMBUS-LANCASTER RD	US-33		7.7	8.2 Segment	
16	2	Suburban Intersection	4	Mahoning	Boardman Poland Rd, Market St	SR-7, US-224		8.67	0.00 Intersection	Undivided Urban Signal 4-Leg
17	2	Rural Intersection	3	Medina	Medina Rd, Ridge Rd	SR-18, SR-94		10.46	0.00 Intersection	Undivided Rural Signal 4-Leg
18	2	Rural Freeway	6	Delaware	INTERSTATE 71	IR-71		8.8	9.3 Segment	
19	3	Urban Freeway	12	Cuyahoga	I-90,IR-00090	IR-90		13.9	14.4 Segment	
20	3	Urban Non-Freeway	8	Hamilton	RONALD REAGAN CROSS CO EB HWY	SR-126		19.1	19.6 Segment	
21	3	Urban Intersection	12	Cuyahoga	E 116th St, Kinsman Rd	MR-2425, SR-8, US-422		1.78	0.00 Intersection	Undivided Urban Signal 4-Leg
22	3	Suburban Non-Freeway	8	Hamilton	NORTH BEND RD	CR-142		2.2	2.7 Segment	
23	3	Suburban Intersection	6	Franklin	Hayden Run Rd, Riverside Dr	CR-32, US-33		6.09	0.00 Intersection	Undivided Urban Signal 4-Leg
24	3	Rural Intersection	6	Morrow	Marengo-Norton Rd, SR-61	SR-229, SR-61		3.22	0.00 Intersection	Undivided Rural Signal 4-Leg
25	3	Rural Non-Freeway	12	Geauga	MAIN MARKET RD	US-422		17.8	18.3 Segment	
26	3	Rural Freeway	7	Clark	IR-70	IR-70		2.5	3 Segment	
27	4	Urban Freeway	6	Franklin	I-71	IR-71		18.7	19.2 Segment	
28	4	Urban Intersection	12	Cuyahoga	E 93rd St, Kinsman Rd	MR-6655, SR-8, US-422		2.67	0.00 Intersection	Undivided Urban Signal 4-Leg
29	4	Suburban Non-Freeway	4	Mahoning	E MAIN ST	US-224		17.7	18.2 Segment	
30	4	Urban Non-Freeway	6	Franklin	SR 315	SR-315		3.5	4 Segment	
31	4	Rural Intersection	6	Delaware	Fourwinds Dr, State Route 37	SR-37, TR-1224, US-36		0.04	0.00 Intersection	Undivided Rural Signal 4-Leg
32	4	Suburban Intersection	8	Butler	Cincinnati Dayton Rd, Tylersville Rd	CR-19, CR-20		4.37	0.00 Intersection	Undivided Urban Signal 4-Leg
33	4	Rural Non-Freeway	4	Mahoning	RAMP FROM IR 80K I80 TO IR 80 I80	RA-50128		0.9	1.4 Segment	
34	4	Rural Freeway	6	Fayette	I-71	IR-71		13.2	13.7 Segment	
	-	5	0	11 25	LZE ND EVDV	ID 75		0.5	^^ .	

HSIP Priority Lists for 2024

- Spreadsheet Available <u>Now</u>:
 Pages Safety Resources and Crash Analysis Tools (state.oh.us)
- Individual County Maps Available <u>Now</u>: <u>MapRoom (state.oh.us)</u>
- Safety Map Viewer Update <u>Soon</u>: https://gis3.dot.state.oh.us/SafetyViewer/





HSIP Application Deadlines



- SHSP Update to launch in September
 - Federal requirement to update every 5 years
 - Due in November 2025
- Crashes YTD (end of My 2024)
 - Fatalities down 9% compared to 2023, still high (far above 2019 levels)
- Target Speed Pilot Program
 - \$25M for 8 corridors across the state
 - Design will be completed by summer 2025; construction by fall 2026

- Statewide Context Classification Model
 - ODOT forming working groups to help develop a statewide model
 - Model would help to inform many of ODOT's processes (such as speed studies, etc.)
 - Goal to complete by end of 2024





FEDERAL SAFETY UPDATES

Recent NPRMs

- NPRM on Highway Safety Performance Measures
 - Released Jan 25, 2024 no final rule has been adopted yet.
 - Until a final rule is published, FHWA and NHTSA published a joint final rule waiving the requirement for identical targets from DOTs and HSOs for FY25.

*Note: Only impacts ODOT, not MPO/RPOs.

HSIP NPRM

Released Feb 21, 2024 – no final rule has been adopted yet.

The Problem

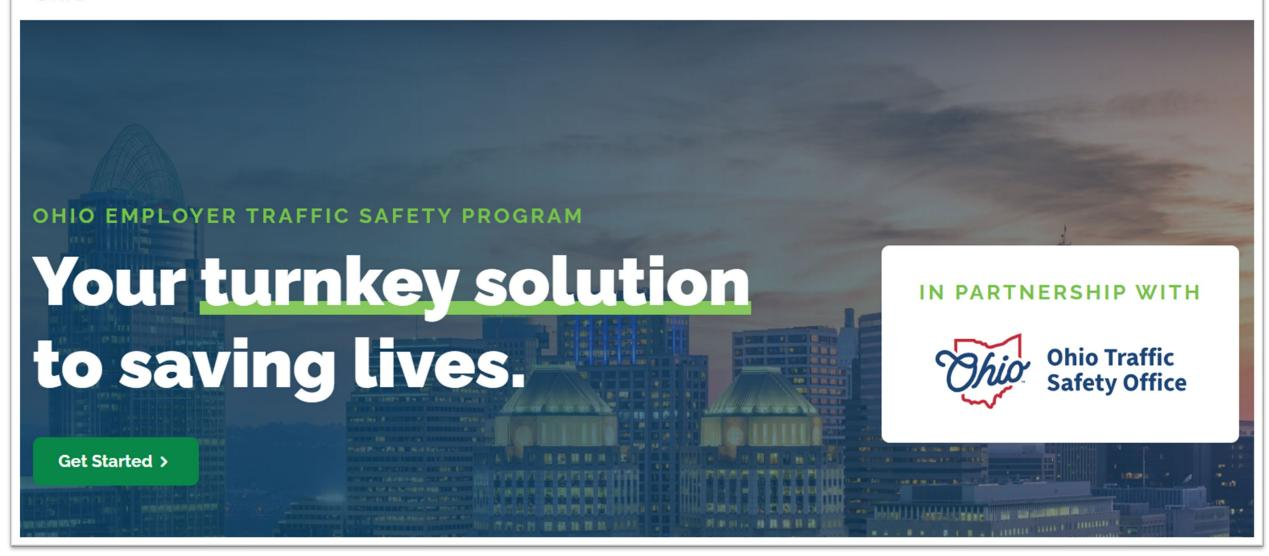
The Solution

Events

Contact Us

Get Our Newsletter

OHIO



Our Driving Concern

an **nsc** program

OHIO

Tracy LeMaire
Program Manager
National Safety Council
tracy.lemaire@nsc.org
337-288-9937









NEXT MEETINGS

- OARC Transportation Safety Subcommittee
 - Thursday, June 13 at 10 AM (virtual)
 - Thursday, September 12 at 10 AM (virtual)
 - Thursday, December 5 at 10 AM (virtual)



